
This year...







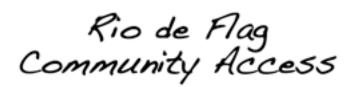












Leroux Springs Named for scout

Springs are the head-waters of the Rio de Flag. Turn right on Snowbowl Road from

Route 180 and park where the road turns sharply right

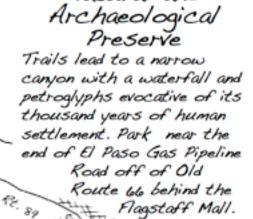
Cheshire Wetland

riparian restoration

after I mile.

and Little Leroux

San Francisco Peaks
With the highest point in Arizona at
12,633 feet, the Peaks' melting snow
and heavy summer rains give the Rio
de Flag periodic flows. Drive up the
Snowbowl Road and ride the lift
for a birds-eye view.



Picture Canyon Natural and

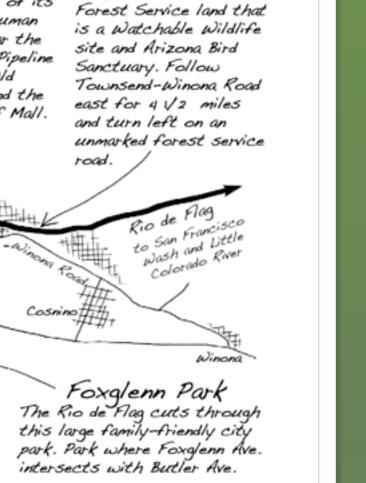
Logan's Crossing This stretch of the

de Flag is Flagstaff's premier birdwatching site and Arizona Bird Sanctuary. Follow east for 4 1/2 miles and turn left on an unmarked forest service

Detailed directions at

friendsoftheriodeflag.org/visit

illustration by Zack Zdinak www.lifedraw.com






Logan's Crossing
















project of the Rio de Flag Greenbelt Restoration Plan. Turn left on Fremont Blvd.

and park in the playground parking solute about a V4 mile on the left.

Frances Short Pond

The abundance of birds at this pond stocked with fish has earned it the designation of a Watchable Wildlife site. Park near the intersection of Thorpe Road and Bonito Street.




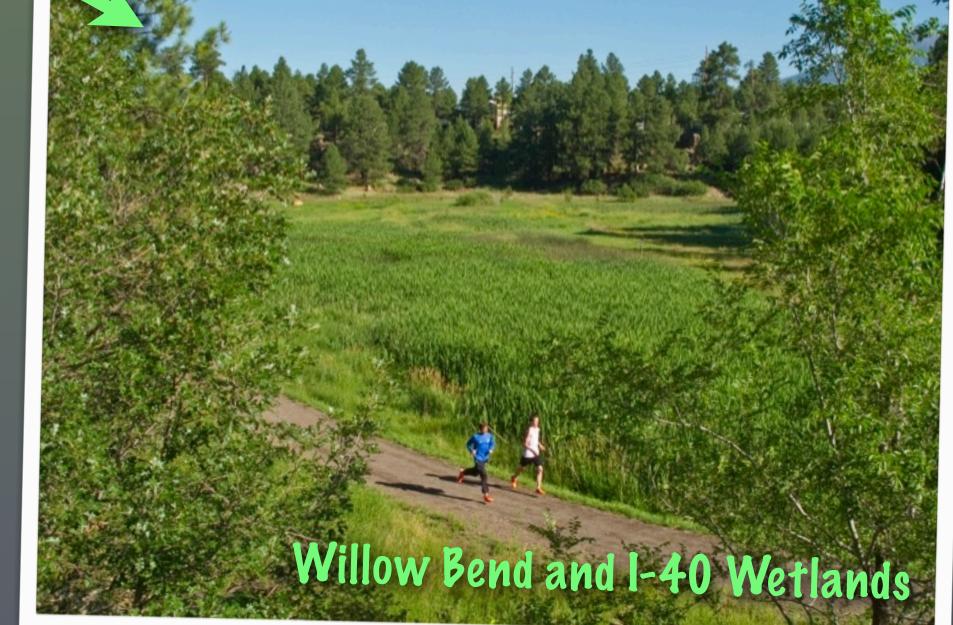
Willow Bend Env. Education Center and I-40 Wetlands A path from the Willow Bend Environmental

Education Center joins the FUTS trail through Sinclair Wash-a major tributary of

the Rio de Flag-to the I-40 wetlands. Park in

the Willow Bend parking lot on Sawmill Pkwy.

















All photographs except

FRIENDS OF THE

RIO DE FLAG

3D map by Zack Zdinak